SoftRF Part 2

Multifunctional DIY IoT-based general aviation proximity awareness system.

Revision: 2.0

Intro

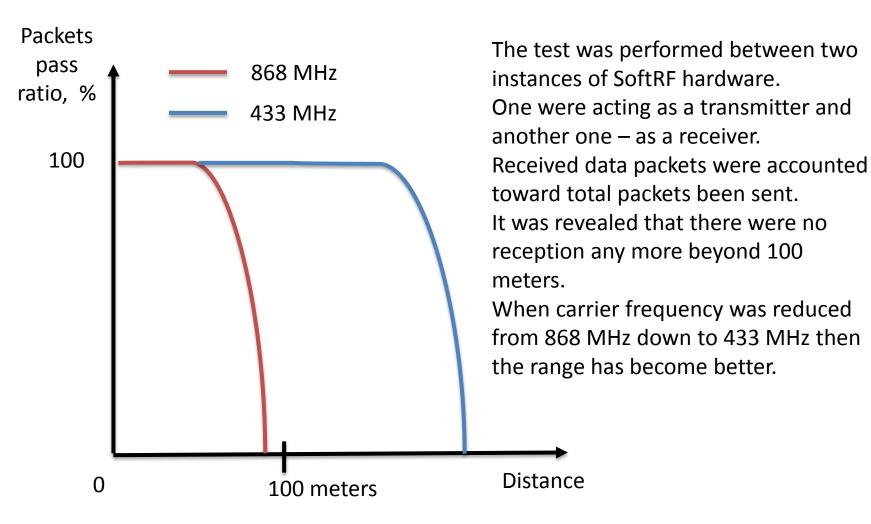
This document is the SoftRF project development update of the progress been made in year 2016.

Author is taking assumption that you are already familiar with last release of the project's white paper. If not, please, read this document first:

SoftRF overview. Part 1.

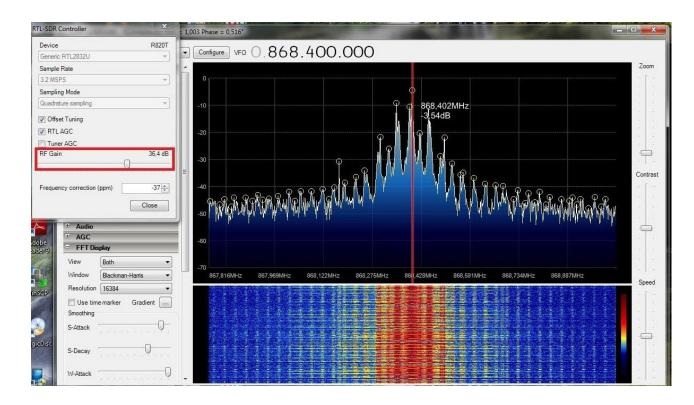
At the end of the previous story a prototype unit were created to pass through preliminary field testing.

First SofRF concept Outdoor test result



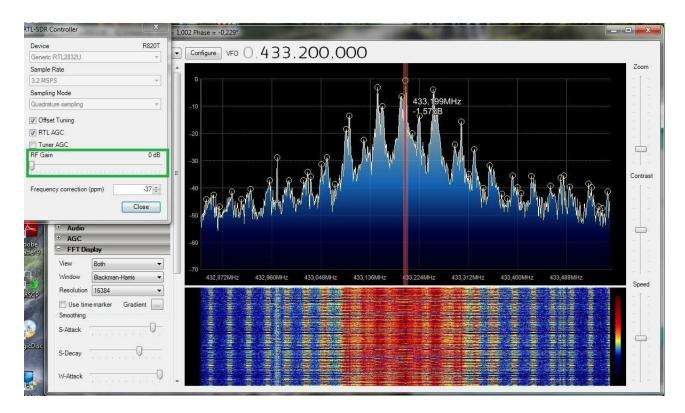
First SofRF concept Signal spectrum at 868 band

Back in the lab it was revealed that **high gain** of analyzer is required to achieve good signal shape at 868 MHz:



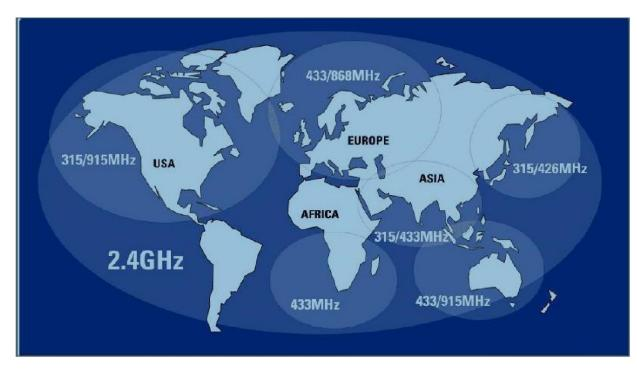
First SofRF concept Signal spectrum at 433 band

And low gain is sufficient at 433 MHz:



Generic NRF905 module

Most of these modules are targeted for domestic China market. While 433 MHz band is legal in this country but the 868/915 MHz band is not (yet).



Generic NRF905 module. Issue #1.



There are 2 reference designs from Nordic Semiconductors specified in NRF905 datasheet. First one is for 433 MHz band and another one is for 868/915 MHz band.

Values for inductors (L) and capacitors (C) are widely different in these designs.

"433 MHz reference design" is implemented in the domestic China NRF905 module.

Generic NRF905 module. Issue #2.




Least expensive 16 MHz crystals are in use in these modules. The crystal may have as much as 100+ PPM resonance frequency offset range.

This means that when the module is set by software to operate at 868.4 MHz – it may actually operate at 868.5 MHz.

When two modules are communicating to each other, one is on 868.4 and the partner is on 868.5 – they typically still able to talk, but the maximum operating range is deteriorating as much as twice.

Generic NRF905 module. Issue #3.



These modules are typically shipped with low quality, ineffective, short rubber duck antenna.

Think to substitute it with a good one as soon as practicable.

Solution 1 for issues #1 and #2. Re-soldering.



"433 MHz reference design" can be converted into "868/915 MHz" one by re-soldering of all dependent SMD components.

To get appropriate L and C values, please, refer to <u>this Nordic</u> <u>Semiconductor's datasheet</u>. Figure 15 on page 37.

Solution 2 for issues #1 and #2. 868/915 version of NRF905 module.



As an alternative source, one may consider to use nRF905-C868 module from Montar Manufacturing, South Africa.

Fortunately, I've found out that some Chinese manufactures produce an export version of the module targeted for EU and US markets. A known good example is <u>this one</u>.





SoftRF Prime Edition



A Prime Edition of SoftRF hardware is a direct successor of "SoftRF concept" that was presented in Part 1. It has exactly the same electrical components that the concept had, but the issues with NRF905 modules were resolved by resoldering. A variety of 868 MHz antennas were also purchased to determine which one is the best.

SoftRF Prime Edition



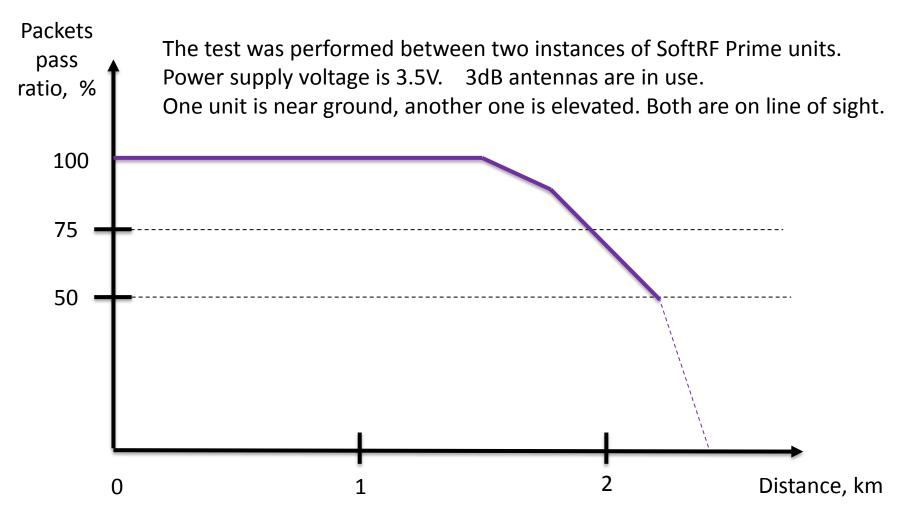
The Prime has also retained PCBless design and "no soldering" rule as much as possible.

A custom 3D printable plastic shell was developed to protect the electronics from environment factors.

The 3D model of this enclosure is shared at <u>Thingiverse</u>.

Performance

Operating range



NRF905 vs RTL-SDR Rx performance



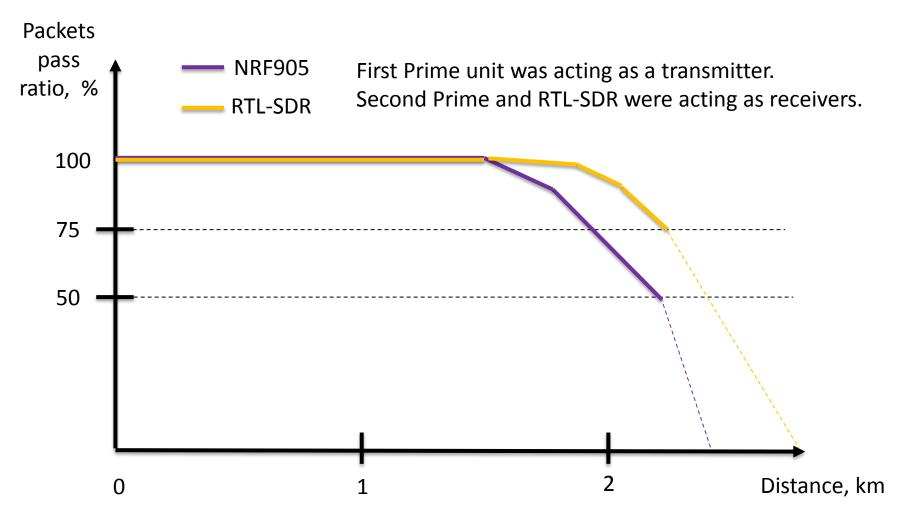
One of the test goals was to compare SoftRF receive performance with some other of open source RF solutions.

One of these, RTL-SDR was tested in factory configuration with "stock" antenna.

RTL-SDR was driven by "<u>Flare</u>" NRF905 software decoder developed by Stanislaw Pusep.

Preamp gain was set at 49.6 dB.

NRF905 vs RTL-SDR Rx performance



Compatibility

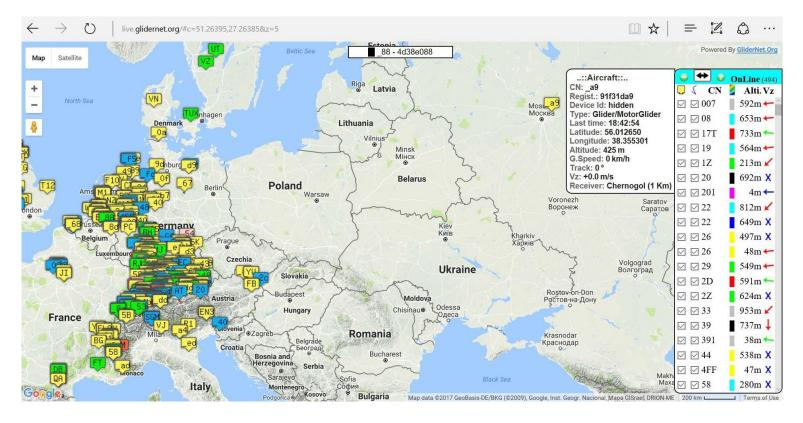
Radio

SofRF does implement a fraction of closed FLARM[™] radio protocol version 6. On the picture below you can see a field test when SoftRF Prime and LX9000/FLARM units are able to see each other.



Radio

It was also verified that SoftRF can operate with Open Glider Network. On this screenshot you may see that infra of OGN can receive signal from a SoftRF unit located near city of Moscow.



Data

SofRF does implement a fraction of open FLARM[™] DATA protocol version 3. It is known to work with XCSoar, Cumulus, LK8000, SeeYou Mobile.



Hardware

Standalone Edition



Based on successful tests of the Prime and taking into account expected demands of soaring and GA societies it was decided to develop autonomous, standalone version of SoftRF.


Standalone Edition:

- has own GNSS receiver ;
- has "smart" firmware ;
- gives traffic alerts with LEDs and audio ;
- supplies NMEA data to onboard flight computer by Bluetooth or Wi-Fi;
- is self-powered.

For more detailed specifications, please, read this wiki page.

Shield


To keep it simple for volunteers to reproduce, it was decided to create a <u>"shield"</u> for all the electronic components. You may already know, this approach is kind of typical for most DIY "Arduino world" solutions.



Modules

Complete board of electronics consists of the shield itself been stuffed with numerous modules and components that are pretty cheap and easily available for purchase from different sources.

For the list of pluggable parts, please, visit this page.



Enclosure




All the electronics is protected by a custom designed case.

Genuine design of this enclosure is shared as well and available for download from <u>this page on Thingiverse</u>.

UAV Edition

A version of SoftRF that is targeted for UAV use had also substantial progress of development through year 2016. The unit shown below is to be connected to UAV's autopilot. MAVLINK 1.0 communication protocol is supported. At this moment, the device is "transmit-only", but this is mostly only current firmware's limitation.



Firmware

License

Source code of SoftRF firmware was released and still maintained under GNU General Public License version 3.

It is distributed in the hope that it will be useful, but WITHOUT ANY WARRANTY.

A friendly reminder for authors who has created derivatives of SoftRF firmware since date of the first publication:

In accordance with GNU GPL you have to keep your source code open!

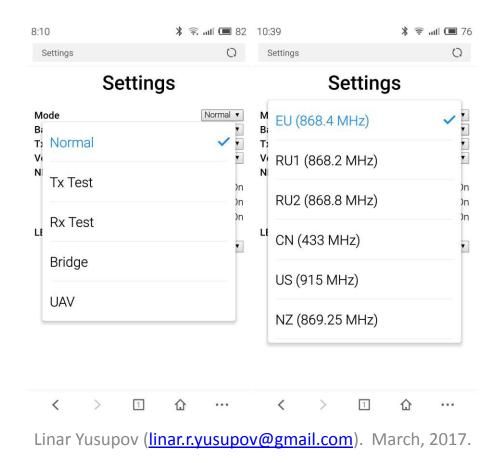
Interface

Since the SoftRF is running on a popular IoT platform, it uses pretty recent human interface method – Web over Wi-Fi. No knobs, no buttons any more. Your smartphone is the primary monitoring and configuration tool.

8:09	🔋 🕫 🖬 🔳	8:10	🎗 🗟 utl 💷 82	23:53 1	\$ 🗟 🖬 🔳 99	
SoftRF status	0	Settings	0	Firmware update	Q	
SoftRF status		Settings		Firmware update		
Device Id Software Version Uptime Battery voltage Packets: - transmitted - received	E13309 0.9 14:20:16 0.18 21449 53542	Mode Band Tx Power (mW) Volume NMEA: GNSS Private	Normal ▼ EU (868.4 MHz) ▼ 10 ▼ Medium ▼ Off ● On ● Off ● On	Choose File No file cho	osen Update	
Most rece	ent GNSS fix	Legacy LED ring: Direction	Off On			
Time Sattelites Latitude Longtitude Altitude	1489381760 5 56.0091 38.3706 182 Firmware update		re and restart			
< >	⊡ û ···	< >	 ① ① … 	< >	1 🕼 …	
	Linar Yusupov	(linar.r.yusur	oov@gmail.com).	March, 2017	7.	

Interface

The firmware is unified across all the SoftRF hardware editions. Current role of the unit can be selected in "Settings" menu. You should also set operating frequency onto which one is legal for your country.



Software

Emulator

While Standalone Edition is a self-contained unit which needs no support from outside, but Prime and UAV, to be effective, both need at least a trustworthy external GNSS source. Software emulator for traffic proximity alerts was developed as an alternative to firmware-based approach.



Emulator is running on an Android tablet as a Python script and is using a built-in GNSS source to get location data and time stamp. Then it emulates FLARM[™] radio and data protocols. SoftRF unit is acting as a raw data bridge between the tablet and "RF Air".

On the left photo an XCSoar for Android is showing a traffic alert with assistance of SoftRF.

Emulator

Navigation software is running on the same tablet/smartphone and is communicating to the Emulator with local UDP network packets. No alteration of navigation software is necessary.

Recently released LK8000 for Android is also known to work with the Emulator.

Emulator

10:52	2 00 🖾		* 6	≅ll 0	1 90
÷	No. 1	SPECIAL KEYS		₽ \$	
395			56.0133	38.357	
5 611			56.0091	38.370	
396			56.0133	38.357	
5 612		aac3aa	56.0091	38,370	
\$ 397		8025fb	56.0133	38.357	
5 613	1488786728	aac3aa	56.0091	38.370	
398	1488786728	8025fb	56.0139	38,358	
5 614	1488786729		56.0091	38,370	
\$ 399			56.0139	38.358	
5 615	1488786730		56.0091	38.370	
3 400	1488786730	8025fb	56.0143	38.358	
\$ 616	1488786731	aac3aa	56.0091	38.370	5 189
8 401	1488786731	8025fb	56.0143	38.358	2 438
617	1488786732	aac3aa	56.0091	38.370	5 189
402	1488786732	8025fb	56.0143	38.358	
618	1488786733	aac3aa	56.0091	38.370	5 188
8 403	1488786733	8025fb	56.0143	38.358	2 438
5 619	1488786734	aac3aa	56.0091	38.370	5 188
2 404	1488786734	8025fb	56.0145	38.358	7 438
620	1488786735	aac3aa	56.0091	38.370	5 187
\$ 405	1488786735	8025fb	56.0145	38.358	
5 621	1488786736	aac3aa	56.0091	38.370	
406	1488786736	8025fb	56.0145	38.358	7 438
622	1488786737	aac3aa	56.0091	38.370	5 187
8 407			56.0145	38.358	
5 623		aac3aa	56.0091	38,370	5 187
408		8025fb	56.0145	38.358	7 438
624			56.0091	38.370	
8 409			56.0144	38.359	
5 625			56.0091	38,370	
8 410			56.0144	38.359	
5 676	1499796741	3345333	56 0001	28 270	\$ 197
		1			

LK8000



Test drive

Test drive



At this moment five Standalone units were manufactured and are currently available for regional soaring and GA pilots in Russia who want to participate in free "3 weeks Test Drive" program.

I plan to test-fly soon all these units by myself as well.

Thank you for your attention!

Development page of this project is located at GitHub:

http://github.com/lyusupov/SoftRF

Welcome to build!

Welcome to contribute!